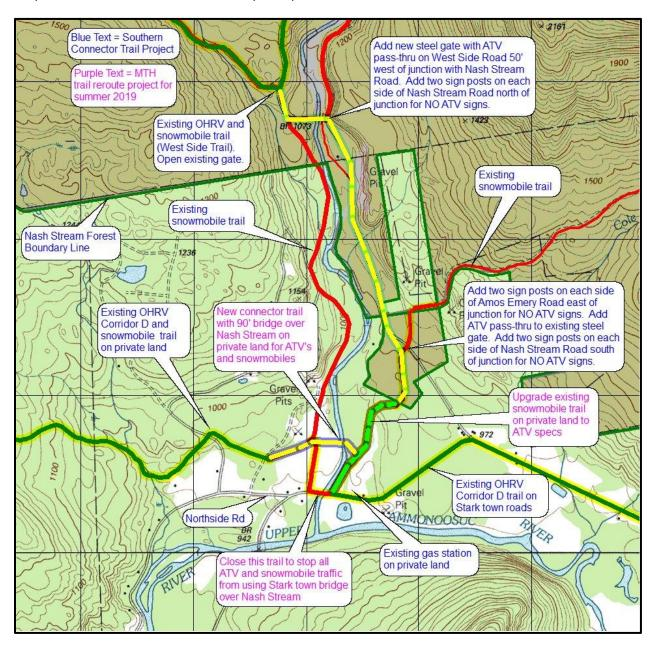
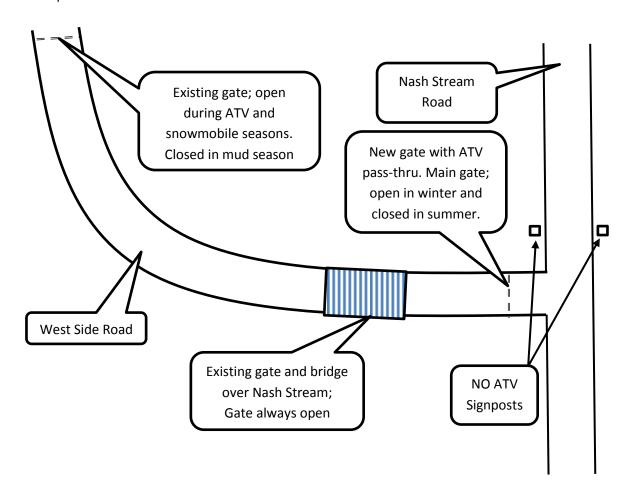
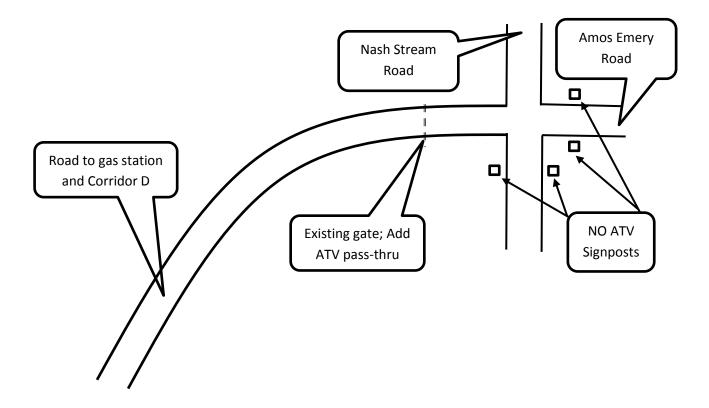
Proposed Southern Connector Trail - Topo Map

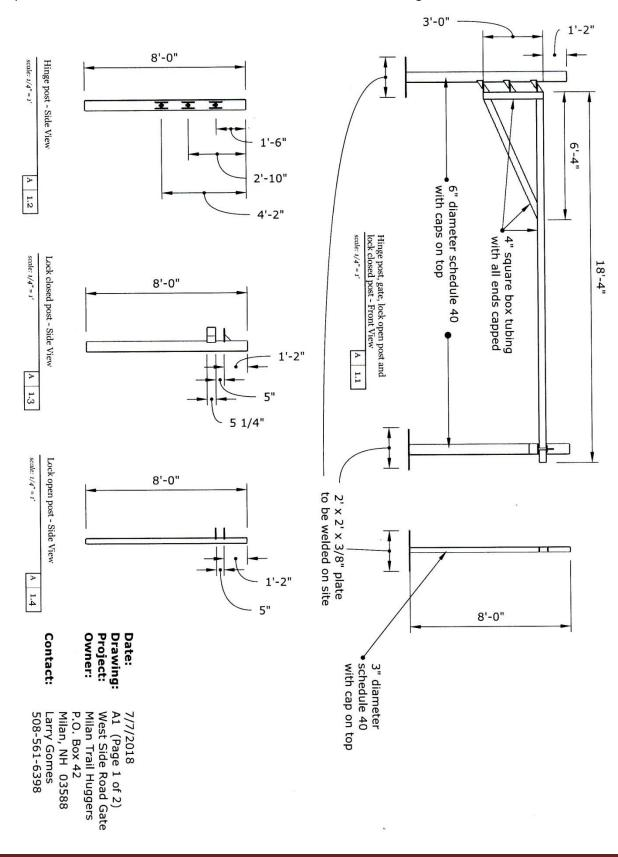


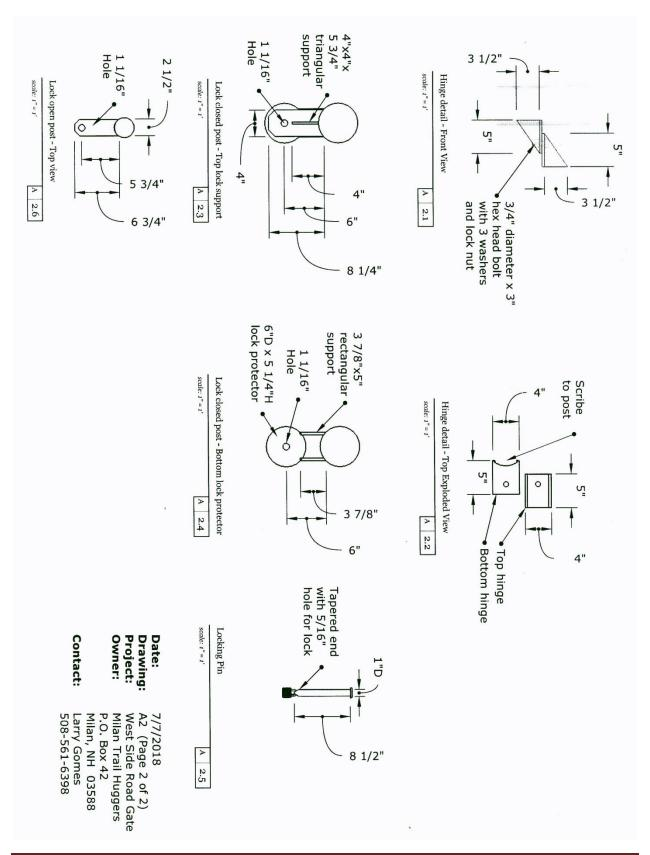
Proposed Southern Connector Trail – Nash Stream Road and West Side Road Trail Intersection



Proposed Southern Connector Trail – Nash Stream Road and Amos Emery Road Trail Intersection







Proposed Southern Connector Trail – West Side Road Gate - Sample gate picture without pass-thru

